Kahoʻolawe Island Reserve Commission Kūkulu ke ea a Kanaloa - The life and spirit of Kanaloa









ABOUT 03

FINANCIALS 06

FY17 PROJECTS 09

LEGISLATIVE REVIEW 19

03 ABOUT THE RESERVE Background, Significance, Clearance 05 ORGANIZATIONAL STRUCTURE Overview, Staffing, Statistics **FUNDING** Support & Operational Expenses VOLUNTEER WORKFORCE FY17 Listing & Demographics **FY17 PROJECTS** Grant Awards, Deliverables, Impact LEGISLATIVE SESSION Results, Next Steps, FAQ, Kaho'olawe Timeline **MAHALO** Individual Donors, Partners, How to Help





The successful projects undertaken by the Kahoʻolawe Island Reserve Commission are the result of an extraordinary formula: a state agency with a strikingly unique mission, innovative grant programs that provide funding for natural and cultural resource management and education, incredible volunteers who donate thousands of hours and immeasurable energy, exceptional financial and administrative support from the State Legislature and Administration and an outstanding staff of dedicated and hard working men and women who can put all of these pieces together.

For several years, the Hawaii Community Foundation has supported a coastal restoration project that combines the efforts of KIRC's Ocean, Culture, Operations, Administrative and Restoration programs. This project has seen the planting of climate-adaptive plants in coastal areas to stabilize the shoreline and protect significant coastal sites, as well as the removal of invasive marine species that prey on native species in Kaho'olawe's near shore waters.

Other team-centered projects include the Seabird Restoration Project, aiming to restore native habitats for endangered species with funding by the National Fish and Wildlife Foundation in collaboration with Island Conservation, and the Alu Like-funded Hui Kāpehe project, in which interns have learned restoration techniques and worked to restore 'uala patches at Luamakika, helped to research and implement biosecurity measures at the Kīhei boat house, and trained and served as crew on the 'Ōhua, among numerous other endeavors.

Through direct funding from the State, the KIRC is moving toward energy and financial self-sustainability with the installation of a 100-kilowatt solar array at Honokanai'a with 80-kilowatt hours of battery storage. Additionally, Capital Improvement Project funds were approved for the planning and design of the future Kaho'olawe Operations and Education Center at the Kīhei boat house site. Both of these projects have benefitted from administrative support from the Department of Land and Natural Resources (DLNR), Engineering Division, who assisted with procurement and contracting.

It is a complex recipe that has brought together our staff, our State representatives and officials, various local and national funding sources, and our volunteers; it has produced great results for Kaho'olawe, and will see KIRC continue to succeed in future years.

- Michele McLean, KIRC Chair





In our 2014 planning document I Ola Kanaloa! (Life to Kanaloa), a Kanaloa 2026 Working Group consisting of KIRC (Kaho'olawe Island Reserve Commission), PKO (Protect Kaho'olawe 'Ohana) and OHA (Office of Hawaiian Affairs) representatives established a shared vision for the near and longterm future of Kaho'olawe. This year, we have been working steadily to bring life to this document by focusing our limited resources on the efforts contributing to this future.

For the KIRC, the most effective way of achieving this vision is to focus on our strengths in continuing to develop and work on projects that heal the physical body of Kanaloa; the natural resources of the island and surrounding waters.

Planting the hardpan with native dryland species, creating mechanisms to slow the effects of surface water erosion and eradicating invasive species to restore native habitats are key projects listed in I Ola Kanaloa! which promote the goal of "Pilina 'Āina: Renewing Connections; honoring the natural

environment and revitalizing cultural relationships through Kanaloa Kahoʻolawe," (I Ola Kanaloa! Program I; download plan at www.kahoolawe.hawaii.qov/plans-policies-reports.shtml). Our oral history, digital library and mobile app projects aim to "preserve the history of Kaho'olawe," (I Ola Kanaloa! Program III). We are also working towards the goal of "creating sustainable shelters, facilities and habitation sites," (I Ola Kanaloa! Program IV), as we begin construction on our solar array for our Honokanai'a base camp and regain on-island agriculture projects to help feed its volunteers and workers.

In the coming year, we look forward to expanding our projects as we begin new coastal and dryland forest planting efforts, develop Kaho'olawe-based curricula in partnership with Maui schools, facilitate Hawaiian science and research opportunities through the University of Hawai'i and begin to build our Kaho'olawe Operations and Education Center at Kīhei. With initial design funding from the State, this new facility will not only allow us to operate more efficiently and better serve the public, but also serve as a means to help sustain the KIRC's on-island efforts while also sustaining I Ola Kanaloa! into the future as a model of sustainable, indigenous resource management.

— Michael K. Nāhoʻopiʻi, KIRC Executive Director

ABOUT

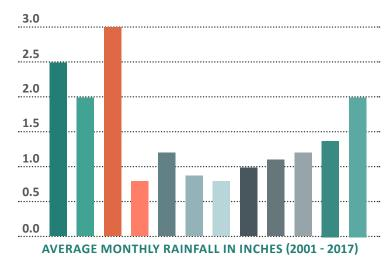


Kaho'olawe is the smallest of the eight main islands in the Hawaiian Archipelago. Eleven miles long, seven miles wide and comprised of 28,800 acres, the island is of volcanic origin with the highest elevation at 1,477 feet. Its slopes are fissured with gulches 50 to 200 feet deep. Approximately 30% of the island is barren due to severe erosion. Formidable cliffs dominate the east and south coast.

Following 200 years of uncontrolled grazing, Kahoʻolawe and its surrounding waters were under the control of the U.S. Navy from 1941 to 1994; used with allies as a live-fire training area. Despite clearance efforts, unexploded ordnance (UXO) is still present and continues to pose a threat to the safety of anyone accessing the island or its waters.


A decades-long struggle by the people of Hawai'i, particularly the Protect Kaho'olawe 'Ohana (PKO), succeeded in stopping the bombing of Kaho'olawe and helped to spark the rebirth and spread of Native Hawaiian culture and values. A 1993 act of Congress conveyed the island back to the State of Hawai'i, although the Navy was held responsible for a 10-year cleanup of UXO and retained control over access to the island until 2003.


A treasured resource for all of Hawai'i's people, Kaho'olawe is of tremendous significance to the Native Hawaiian people. In recognition of the special cultural and historic status of



Kahoʻolawe, the island and the waters within 2 nautical miles of its shores were designated by the State of Hawaiʻi as the Kahoʻolawe Island Reserve in 1993.

In 1994, the Kahoʻolawe Island Reserve Commission (KIRC) was established by the State of Hawaiʻi, under the Hawaiʻi Revised Statutes, Chapter 6K, to manage Kahoʻolawe, its surrounding waters, and its resources, in trust for the general public and for a future Native Hawaiian sovereign entity.





Tapono Cordero-Hoopai, 2011 intern, started this 'uala patch at Pu'u 'O Moa'ula Nui. Today, it is a thriving food source for volunteers.

ORGANIZATIONAL STRUCTURE

Commissioners (7)

appointed by the Governor

Executive Director

Programs & Operations Staff (8)

Executive & **Administrative** Staff (6)

Volunteer Workforce (660)

years managing Kaho'olawe restoration 417,834 native plants (re) introduced 12,486 volunteers escorted & trained on-island

tons of marine debris removed

Executive Director Public Administrative Maintenance Natural Ocean & Vessel Specialist Specialist Specialist V Specialist III GIS/LAN Logistics Specialist ORS II Specialist NRS III Commission Volunteer Coordinator Coordinator Administrative (UXO Safety Specialist)

STAFF: 15 full-time positions (See page 20)

MANAGEMENT: By statute, the Commission consists of 7 members appointed by the Governor provided that 1 is a member of the Protect Kaho'olawe 'Ohana (PKO); 2 are appointed from a list provided by the PKO; 1 is a trustee or representative of the Office of Hawaiian Affairs; 1 is a county official appointed from a list provided by the Mayor of the County of Maui; 1 is the Chairperson of the Board of Land and Natural Resources; and 1 is appointed from a list provided by Native Hawaiian Organizations. (See page 22)

AREAS OF OPERATION: Offices rented in Wailuku (Maui), 8-acre Boat House site in Kīhei (Maui), Kahoʻolawe Island (45 sq miles or 28,000 acres) and Reserve waters extending 2 miles from shore (80 sq. miles or 51,200 acres).

BUDGET: \$1.5M

FUNDING:

State, charitable grants, access permits, individual donations & membership fees.

TAX EXEMPT: The KIRC is a 170(c)(1) government nonprofit authorized per IRS Publication 557 to receive tax-deductible contributions to programs that serve a public purpose.

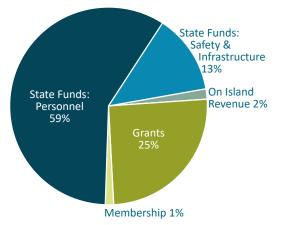
FY17 UPDATE: Commissioners met during four public meetings in FY17 to review and approve the KIRC Financial Self-Sufficiency and Sustainability Plan draft and to form a Kihei Operation/Education Center Planning Working Group (December 1, 2016); to review and approve proposed CY17 access dates and activities for the Protect Kaho'olawe 'Ohana and to review and approve legislative positions for the 2017 session (February 16, 2017); to approve Honokanai'a Base Camp photovoltaic and alternative energy conceptual designs and discuss the progress of KIRC-related legislative bills (April 4, 2017); and to review and approve the FY18 budget (June 26, 2017).

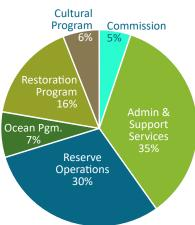
FUNDING

FY17 GRANTS The National Fish and Wildlife Foundation Keystone Initiative: \$150,000 (24 months) Page 9 Hawai'i Invasive Species Council: \$49,066 (12 months) Page 10

- Native Hawaiian Museum Services, Institute of Museum and Library Services: \$49,935 (24 months) Page 11
- Hawai'i Tourism Authority: \$45,200 (12 months) Page 12
- Alu Like, Inc. Native Hawaiian Career and Technical Education Program \$269,113 (12 months) Page 13
 - Office of Economic Development, County of Maui: \$20,000 (12 months) Page 14 + \$25,000 (12 months) Page 15
 - Hawai'i Community Foundation's Community Restoration Partnership: \$50,000 (12 months) Page 17







was incredibly professional, excellent educators and communicators, passionate about their work, informative all the while putting safety first. We all

SUPPORT & REVENUE	FY15	FY16	FY17
General Fund Appropriations	N/A	\$799,575	\$1,006,109
Program Grants	\$366,698	\$739,244	\$354,698
Charitable Contributions	\$10,689	\$42,825	\$18,952
Other Income	\$84,840	\$31,595	\$23,480
Interest on Trust Fund	\$60,365	\$1,149	\$2
Total Support & Revenue	\$522,592	\$1,614,388	\$1,403,242

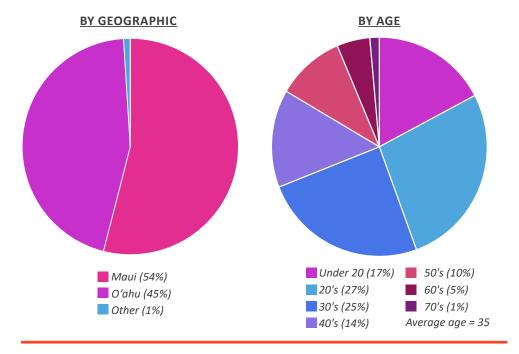
OPERATING EXPENSES	FY15	FY16	FY17
Commission	\$63,993	\$53,209	\$78,011
Admin & Support Services	\$801,720	\$498,950	\$528,876
Reserve Operations	\$1,429,470	\$657,115	\$454,313
Ocean Program	\$212,709	\$61,521	\$112,576
Restoratiom Program	\$399,807	\$198,244	\$247,032
Cultural Program	\$215,681	\$145,125	\$89,974
Total Operating Expenses	\$3,123,380	\$1,614,164	\$1,510,781

TRUST FUND BALANCE	FY15	FY16	FY17
Beginning Balance	\$3,123,151	\$522,362	\$522,587
Support & Revenue	\$522,592	\$1,614,388	\$1,403,242
Operating Expenses	\$3,123,380	\$1,614,164	\$1,510,781
Ending Balance	\$522,362	\$522,586	\$415,048

VOLUNTEER WORKFORCE



'The KIRC staff are extremely competent and passionate, which is great to be around. Having culturally relevant information/ talk story during the day and after dinners was welcome. Mahalo nui for the great and often unnoticed work that KIRC does to malama Kaho'olawe. - Momi Awo, Queen Lili'uokalani Children's Center, Maui Unit. Pictured: Volunteers with Pueo Working Group



MĀLAMA

The KIRC has been tasked with a monumental endeavor that has and will continue to require thousands of hands over several generations to accomplish. By partnering with communities, school groups, professional organizations, conservation agencies, foundations and public outlets, the KIRC works to foster a culture of stewardship and conservation for Kahoʻolawe and for all of Hawai'i's cultural and natural resources.

During FY16, 660 volunteers accessed Kahoʻolawe through 28 individual service trips.

"Being on Kanaloa has been a dream of mine for so many years, I never thought it would be a reality. Words cannot even explain the mana we felt on Island. For me it was [an experience] that could not be bought, I needed to earn it by honoring the presence I was in. The staff made us feel right at home and for us it was about the 'ike and kokua that was felt. I leave a different haumana of Kanaloa and hopefully will not forget the 'ike that comes with, so I will be able to share all about my experience on Island that cannot be given, only earned. This is just the beginning and I know many lessons will follow."

— Tina Kawai, University of Hawai'i Maui College

HAWAI'I NATURE CENTER Janice Brown Michelle Harman Pauline Kawamata Kelson Lee Laura Mizumoto **Darryl Nishimoto** Amber O'Reilly Jeremy Percich Nylen Takanashi Jamie Tanino

Amy Tsuneyoshi

HAWAIIAN CANOE **CLUB KANE** Jonas Arcikaukas Jordon Black Marcio E Silva Matt Earls Jason Elizares Ronald Erb Joe Foster **Ronald Johnston Brian Market Andy McComb** Florent Michelier Sean Pierce

HŌKŪLE'A Abraham Ah Hee Roman Corpuz Kawai Hoe Kauilani Murphy Jason Sanada Kalā Tanaka

UH MĀNOA COLLEGE OF ENGINEERING John Ewalt Patricia Fifita Josh Irvine

HAWAIIAN PADDLE SPORTS Maikai Cadman

Jimmy Kahele

Jordon Melcher

Chris Feleppa Nicholas Garvin **Curtis Geary** Lila Jones Timothy Lara Rowdy Lindsey **Matt Robson**

Emily Stout

Gillian Carey

HUI KĀPEHE PARTICIPANTS Myrna Ah Hee Michael Asami Malia Barros Brandon Benz-Mar **Eric Burgess** Kayla Chang **Kenny Dudiot-Enos** Iwalani Fonoimoana Jason Gante Shannon li Alicia Kalepa Archie Kalepa Koty Kalili Hope K-Aloha Roger Kaluna Jr. Maikai Kama Shalia Kamakaokalani Florentina Kawai Lia Libonati Ainsley Lopez Mika Madali Savanah Marfil Amy Markel Daniel Miranda Camille Montero Melissa Montilliano Chris Oka Lucus Park Aukai Rieman Nalu Robinson Joshyln Rodrigues Joshylyn Rodrigues Jasselyn Sedeno Tazman Shim Melissah Shishido

INDIVIDUAL **VOLUNTEERS** Christopher Alt Mike Asami Sylva Cechova **Ana Ching** Lyndsey Devine Darin Fujimori Kukui Gavagan Anela Greig Mia Hall **Brandon Hand** David Kauha'aha'a MiQe Klemme Loy Kuo Jenny Learned Tony Livic Jake Luckman Burt Lum

Brianna Tagonan

Johnboy Tagonan

Micah Torres

Mitchler Montilliano Poema Pescia Brian Sato Leslie Scamacca **Boz Schurr** Daniel Southmayd Martin Stepanek Weston Sumner Sarah Thompson Amy Vander Veur Bonnie Vander Veur Sarah Vander Veur **Garrett Ward** Milton Yamashita Sadie Youngstorm

ISLAND **CONSERVATION & PROJECT PARTNERS** Emily Bjerre **Javier Contin Martinez** Lynx Gallagher Scot Godwin Mele Khasla Peter McClelland Chiemi Nagle Rebecca Pederson Jay Penniman **Forest Starr** Kim Starr David Will

KA PĀ HULA O KA LEI LEHUA Anoilani Aga Tori Ann Bento-Souza Mara Bacon-Chang Kaliko Baker Tammy Baker Theo Baker **Snowbird Bento** Kalei Bento **Kawahine Bento** Kawi Bento Leo Bitte John Borden Jr. Frank Damas Tommie Davidson Jr. Kameron Freitas Kuuipo Freitas Kamalani Johnson Domonic Jones Kapana Kaeo Kaipulaumakaniolono Pili Kamakea-Young Makana Kane Kuahiwi Rylen Kaniaupio Shawna Kapana

Kellen Kelson

Kilinoe Kimura **Gary Krug** Kaulakauikeaokea Krug Leleapaoo Krug Merriemle Krug Jax Laakea Awong Ian Maioho Katina Marx Kupajanaha Marx **Uilalani Marx** Makana Melchor Kawaianuhea Moss Jesse Neuman Wainohia Pelosa Billie-Jo Peloso Hiapokeikikane Perreira Cyrus Seto Amber Souza Pua Souza Malaea Spencer Kaleihalia Tolentino-Perry **Bruce Watson** Spencer Yim

SCHOOL: KULA KAIAPUNI 'O **KEKAULIKE** Adriana Araneta Mahonri Atkinson Ka'eleke Bulusan Kili'ohu Bulusan Samantha Emmsley Hoomana K. Colleado Luke K. McLean Aulii Kamalii Aheone Kanamu Rebecca Kapolei Kaiili Cynthia Lehua Jiminez Leigha Makanaokalani Zayden Mokiao Skyler Nelson Aina Sato Wailupe Subega

KEKAULIKE HIGH

LAHAINALUNA HIGH **SCHOOL** M'Chelle Aguinaldo Michael Aguinaldo Ivory Awai-Pascual Marissa Ayonayon Nate Beard Alysha Brown Kieran Groh Briana Hurley Keith Ideoka Kahealani Mano-Kapu Lexa Oraa

Jake Rodrigue Mark Watasaki **Nancy Young**

NOAA **Grace Chon** Carmen Defazio Ted Grupenhoff Ed Lyman Tracy Mercer


NĀ KAI 'EWALU **CANOE CLUB** Brooke Anderson Stephanie Franklin Mike Lambert Aliyah Palad Louisa Palad Jason Stein Noa Wainui Shahlia Wainui

PACIFIC CENTURY FELLOWS. Lisa Ayabe Doris Bitonio Ryan Char Michelle Kurihara-Klein Mathew Lamon Christopher Lovvoran Jesse Markham Scot Matayoshi Jaime Oliveira Trevor Ozawa Tiffany Tanaka Kimi Yuen

PROTECT KAHO'OLAWE <u>OHANA</u>

QUEENS MEDICAL CENTER Walden Au Matt Dekneef Daniel Goya Lea Kaawaloa Ryan Kanakaole Jaclyn Kim Michael Kim Seu Jason Kimura Makana McClellan Vincent Monaco Kimo Todd Noelani Yamashita Ivy Yeung

KAHO'OLAWE ISLAND **SEABIRD RESTORATION** PROJECT



Through a collaboration with Island Conservation funded by the National Fish and Wildlife Foundation, a long-range faunal restoration plan is now being implemented to restore the Kaho'olawe Island Reserve as a sanctuary for rare and endangered wildlife species in Hawai'i.

RATIONALE

- The Hawaiian archipelago accounts for only 0.2% of the US land area but is home to nearly 75% of recorded extinctions in the U.S. Invasive species are the leading cause of these extinctions, and the impacts that feral cats and introduced rodents have on seabirds, land birds and native plants are well documented worldwide.
- As a federally protected Reserve, Kaho'olawe is a sanctuary for rare species where human disturbance, development, and light pollution are negligible.
- Part of the KIRC vision is that Kanaloa is a pu'uhonua and wahi pana where native Hawaiian cultural practices flourish.
- As a top-ranked site for reintroduction and establishment of rare birds, restoring seabird populations on Kaho'olawe can significantly advance opportunities for participation in and awareness of traditional Native Hawaiian cultural practices.

In FY17, implementation proceeded with monthly data collection and field work accesses that complemented inter-agency partnerships with United States Geological Service/ Pacific Island Ecosystem Research Center, United States Fish and Wildlife Service, the Honolulu and USFWS National Raptor Programs, and the Pacific Cooperative Studies Unit/ Maui Nui Seabird Recovery Project — established in the form of three project working groups: pueo (short-eared owl), 'ōpe'ape'a (Hawaiian Hoary Bat) and Hawaiian seabird.

DELIVERABLES



A project steering committee of statewide conservation leaders including technical and cultural experts, visionaries and Kahoʻolawe stewards met regularly over the course of two years (2013 - 2015) to chart the financial, cultural, social, regulatory and biological issues associated with the removal of invasive vertebrates from Kahoʻolawe.



A project management team synthesized all meeting details and affiliated research to produce: A Business Plan for the Restoration of Hawaiian Bird Life & Native Ecosystems on Kahoʻolawe, (kahoolawe.hawaii.gov/plans-policies-reports.shtml).



Non-toxic bait studies were implemented during monthly Reserve accesses by Island Conservation and the KIRC's Ocean and Restoration teams in 2016 and 2017.



In partnership with the Hawaiian Islands Species Committee, a *Biosecurity Implementation Plan for the Island of Kaho'olawe* (kahoolawe.hawaii.gov/biosecurity.shtml) was written by a biosecurity advisory committee. The plan is intended to identify necessary protocols, vectors and quarantine procedures to keep additional Invasive Alien Species (IAS) from entering the Reserve.



Automated acoustic monitors, also called songmeters, were positioned at strategic points throughout the Reserve. Complemented with regular surveys & monitoring, three project working groups (pueo/ shorteared owl, 'ōpe'ape'a/ Hawaiian Hoary Bat and Hawaiian seabird) determined presence, population and certain behaviors of a number of endangered species.

BIOSECURITY PLANNING



With the goal of keeping any additional Invasive Alien Species (IAS) from entering the Kaho'olawe Island Reserve, KIRC and PKO worked together in FY17 to develop a Biosecurity Implementation Plan for the Island of Kaho'olawe (kahoolawe.hawaii.gov/ biosecurity.shtml). Written by a biosecurity advisory committee comprised of personnel from each organization, the plan identifies necessary protocols, vectors and quarantine procedures. Using a Prevention and Early Detection/Rapid Response (ED/RR) approach, actions are divided into three categories: prevention & education, detection and response. This project was funded by the Hawai'i Invasive Species Council and the National Fish and Wildlife Foundation.

TAKEAWAYS

- Land-based biosecurity: all supplies, equipment, personal gear and ceremonial offerings used for cultural practice to be carefully inspected before bringing any plant material to Island.
- Baseline botanical surveys have been established at the Kīhei, Maui boat house property as well as several main ports of entry on Kaho'olawe. Results of floral and faunal (vertebrate and arthropod) surveys on are detailed in the plan.
- Plant nursery protocols for IAS plus methods for control and eradication.
- Ocean-based biosecurity: new protocols outline responsibilities of captains and boaters entering Reserve waters and list invasive seaweed species to the Reserve.



DELIVERABLES: 8 of the biosecurity signs pictured above were installed on Island as part of this project. Additionally, all related standard operating procedures were revised online; 200 acres were surveyed for fountain grass, khaki weed and other IAS on Kaho'olawe; fire ant surveys and bait stations were implemented at our Kīhei site and career development training in invasive species management was carried out for the KIRC's Hui Kāpehe program.

THE KAHO'OLAWE LIVING LIBRARY

PROJECT BACKGROUND & PROGRESS

In 2014, the KIRC received a 2-year grant through the Native Hawaiian Museum Services Program of the Institute of Museum and Library Services to develop a virtual museum pilot project. Designed in collaboration with cultural and library science consultants, the online database, entitled the Kahoʻolawe Living Library, presents a community-curated collection of archived photos for educational use. By creating access to these resources, we further our mission of providing access to Kaho'olawe.

In FY17 an additional grant was made to expand the database and to create a mobile "app". This project supports virtual exploration of the Reserve as users discover the archived collection piece by piece and story by story. Expansion and design will continue through June 2018 with plans to apply for additional funding for collections collaborations.

DELIVERABLES

- ✓ A searchable, publicly accessible database
- Mobile phone applications for iOS and Android users
- 300 properly preserved and logged/ archived photos
- ☑ 3 oral history films

☑ Outreach including presentations at the 2017 International Conference of Indigenous Archives, Libraries and Museums (ATALM) at Santa Ana Pueblo in New Mexico; Nā Waihona Waiwai: Strengthening Native Hawaiian Students' Access to Archival Collections in Hawai'i; 4 newspaper articles and a 40% increase in web engagement.


<u>livinglibrary.kahoolawe.hawaii.gov</u>

PROCESS

Assess Community Need Collaborate with Museum Studies Ш Consultant/s to Determine Sample Collection Process Sample Resources for Ш Museum Archive Software Establish Database Content IV Management System + User Interface

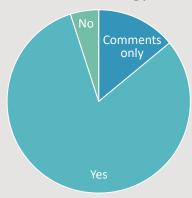
CATEGORIES Based on I & II Above

V Engage, Educate and Evaluate





Question: "During our initial survey process, we heard that you wanted access to Kaho'olawe resources as a way to feel more in touch with Kaho'olawe itself. Is this an effective starting point?"



Selected Feedback:

- Yes, the library consists of many photos and documents relating to its history. Those unable to go to Kahoʻolawe can now have a good resource to view its photos and a general review of its documents.
- Way too much metadata provided.
- I have wanted to go there my entire life. I can't think of a better way to get in touch with the
- No money should be used to clean up the island.
- Yes, it is because it accesses the reasons to preserve the island as a cultural resource.
- This is definitely a great starting point. It reveals environment and work being done which is very tangible and personal for the viewer. It is good to see what more needs to be done and how much has been done over the years. Kudos to the leadership and all the hard work they have put in.
- Making people aware is half the battle.

Archive item photos: Terri Gavagan

"These are treasure finds for the researcher, the advocate and the student who continue to present the need for restoration." — Eva Hubbard, survey respondent



"Awesome! Born and raised on Maui, I remember hearing the bombing. So great to learn more historical and cultural information about the island." — Kevin Gavagan survey respondent_



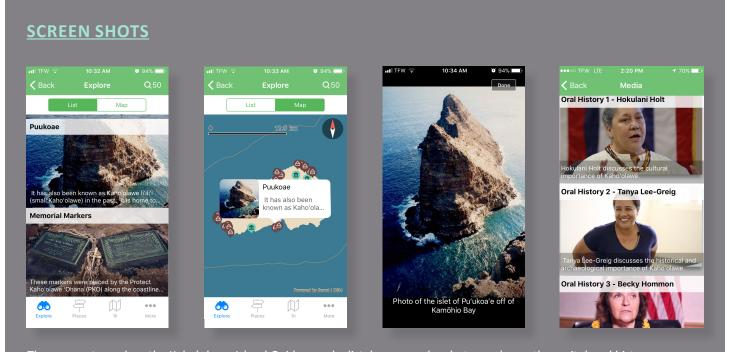
KAHO'OLAWE ISLAND GUIDE MOBILE APP

FY17 saw the launch of the Kaho'olawe Island Guide mobile "app" (available under "Quick Links" at kahoolawe.hawaii.gov). Developed through the Kūkulu Ola Living Hawaiian Culture Program of the Hawai'i Tourism Authority and IMLS (page 11), the app provides a map of the Reserve divided by 'ili (smaller sections of an ahupua'a) with clickable images, oral histories and artifacts selected through public demand.

A work-in-progress by design, this project acts as a new level of engagement for those interested in accessing Kaho'olawe. Much like its predecessor, the Kaho'olawe Living Library, the app will evolve as the KIRC's collection grows. Our current Living Library grant project will support further development of the app, and we plan to continue fundraising into FY18.



"The traditions and history of Kaho'olawe have time-depth and connect all to Hawai'i. With the passing of time, and as a result of the restrictions placed on the island, people have been detached from opportunities to live and experience the history of Kahoʻolawe. The new Kahoʻolawe app is a way for our island communities to reconnect with the legacy landscape— to keep knowledge of place real in our lives. Apps like this one, and the one that we developed for the island of Lāna'i, are important because they bring traditional knowledge, from diverse and difficult to locate repositories, to the people. People who are informed become aware of the value of place, and can help build sound stewardship actions." — Kepā Maly, project consultant + director of the Lana'i Culture and Heritage Center



Three ways to explore the Kahoʻolawe Island Guide app: by list, by map or by photo — plus — three vital oral history perspectives are available: Cultural (by Hōkūlani Holt, former KIRC cultural manager and implementer of the Kahoʻolawe rain ceremony); Archaeological (by Tanya Lee-Greiq, Maui Office Director, Cultural Surveys Hawaii); and Federal/ Navy (by Becky Hommon, environmental counsel for the Navy during the turnover of Kaho'olawe from Federal to State hands).

HUI KĀPEHE



Erosion control workshop at Pokaneloa



Waihe'e Refuge workshop



Mālama 'āina work day, Kīhei Boat House



Oli, pule and mana'o, Kapono'ai Molitau



Group shot



'Opihi & fish ID class, Maui Ocean Center



S.C.U.B.A. certification training, Makena



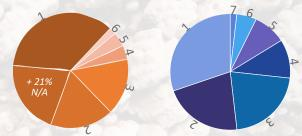
'Uala food source at Pu'u 'O Moa'ula Nui

Now completing its third cycle of grant sponsorship, Hui Kāpehe offers Native Hawaiian students intensive training in information management, health & safety, marine resource management, land resource management and cultural education. Through sponsored certifications, guidance by UH Maui College partners, regular mālama 'āina events and work trips to Kaho'olawe, kāpehe complete a rigorous curriculum with the ultimate goal of preparing Native Hawaiians to become a more competitive force in the workplace.

DELIVERABLES

In FY17, 50 total college students participated in Hui Kāpehe representing 6 colleges:

1. University of Hawai'i Maui College	36%
2. Honolulu Community College	18%
3. Leeward Community College	16%
4. UH West O'ahu	4%
5. University of Hawai'i at Hilo	4%
6. Kapi'olani Community College	2%



Top major areas of study for participants include:

1. Hawaiian Studies	30%
2. Undecided	21%
3. Science	21%
4. Liberal Arts	11%
5. Business	9%
6. Technology	5%
7. Safety	2%

The KIRC has been awarded \$269,113 to continue this program for the term September 2017 through August 2018. FY18 goal: 50 additional Native Hawaiian students complete the program.

FY17 OFFERINGS

Biosecurity education
Boater education and ocean safety
Coastal habitat assessment
First aid + CPR certification
Hawaiian natural dye workshop
History of Moku'ula & Waiola
Kaho'olawe history & culture
Kalo and Lauhala workshops

Landscape Industry Certified
Technician training
Mālama 'āina work days
Native Hawaiian plantings
'Opihi surveying and assessment
OSHA training
PADI open diver certification
Unmanned Aircraft Systems (UAS)
certification and best practices
Waihe'e coastal hike with

Hawaiian Islands Land Trust

"The sheer volume of knowledge of the staff, from the significance of specific areas of the island, to the recent history and current status of invasives, to the dedication to the work and guidance of the volunteers towards restoring the land, all added up to a very educational and meaningful experience. I can only hope the small amounts of (work) we supplied will help continue the mission of restoration of Kanaloa. Thank you to the staff for keeping us safe, and for guiding us towards a successful access experience." — Melissa Rietfors, ALU LIKE Program Monitor and Evaluation Specialist

SUSTAINING COMMUNITY ACCESS





Connecting Kaho'olawe to facilities on Maui is the most important aspect of the KIRC's logistics system. Transporting critical materials, supplies, equipment and personnel needed to accomplish the work on Kaho'olawe requires a dedicated and highly trained crew.

In FY17, the Office of Economic Development, County of Maui (OED) granted funds to replace a 45-foot galvanized steel trailer. The Sustaining Community Access to Kaho'olawe: The 'Ōhua project allows the KIRC to load more equipment and

supplies while at our Kīhei Boat House facility while the KIRC landing craft is still on the trailer instead of having to launch the landing craft and loading from the pier. This reduces the amount of time spent on the Kīhei Small Boat Harbor piers and improves our community relationship with the diving and fishing boats that struggling to launch boats at the heavily used pier. The new trailer has also reduced our downtime due to trailering 'Ohua and allows us to better serve the community by providing regular educational and service trips to Kaho'olawe.

SELF SUFFICIENCY

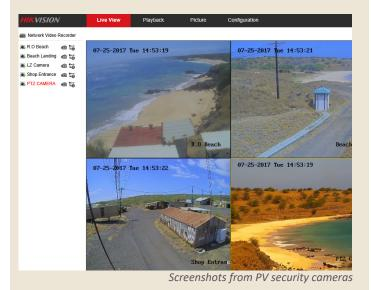
Alternative Energy: Energy generated in ways that do not deplete natural resources or harm the environment, especially by avoiding the use of fossil fuels and nuclear power.

UPDATE

The KIRC received an FY17 grant through the County of Maui Office of Economic Development supporting its longstanding alternative energy and economic self-sufficiency efforts.

The Sustainable Security and Program Management for Kaho'olawe Base Camp project added a new component to our goal of creating a completely renewable energy power grid on Kaho'olawe; by integrating a photovoltaic/power inverter system into KIRC's existing communications system, we can now monitor on-island operations via fixed and movable web-based cameras. This project improves safety and security while extending educational programming.

Today, the KIRC is highly dependent upon diesel for energy production in Base Camp. Due to the high amounts of solar radiation that Base Camp in Honokanai'a receives, PV energy has the potential to eventually replace fossil fuel as the primary source of power generation making Kaho'olawe the first island in the State to be completely energy independent.



WARNING

UNEXPLODED ORDNANCE DANGER

Entrance into Kaho'olawe Island Reserve can cause SERIOUS INJURY or DEATH.

Unauthorized entrance into Kaho'olawe and into the water within two miles of Kaho'olawe is prohibited

OUTCOMES



Fixed and movable cameras now allow KIRC staff to monitor beach and surf conditions, improving preparations for ocean transport or weatherinduced cancelations and preserving the condition of the 'Ōhua landing craft and repair costs.



Honokanai'a Base Camp is monitored closely for safety and operations recording as well as potential violation of the Reserve's boundaries.



Screenshots from the remote camera are now posted to the KIRC's Ocean Program Update webpage, documenting marine mammal sightings and ocean conditions.

PAST PERFORMANCE

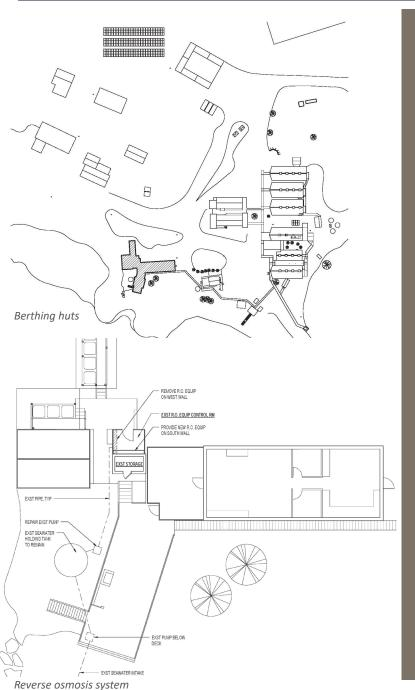
FY10: In partnership with Maui Community College, the first solar panels were installed on Kaho'olawe (powering Honokanai'a's hot-water system), thereby launching the KIRC's long-term plan for Kaho'olawe to become the first energy self-sustaining island in Hawai'i.

FY14: Funding from the County of Maui enabled the KIRC to pilot a stand-alone, battery backup photovoltaic system to provide sufficient electricity to volunteer berthing areas with light, fans and power to recharge electronic devices off of the Base Camp's electrical grid.


FY15: County of Maui grant funds subsidize a solar cooling system project that directly converts solar energy from photovoltaic panels to power air condition systems within two Base Camp buildings; a necessity for preserving food and materials for workers and volunteers.

FY16: State CIP funds support design of the Honokanai'a Renewable Energy and Energy Conservation project. After a year-long contracting process, the KIRC and DLNR Engineering Division selected Dawson Technical, LLC as the design-build firm, stating "the primary goal of this project is to establish the building blocks for energy independence and sustainability with reduced reliance on fossil fuels for the future of Kahoʻolawe." The team's designs (see page 16) include installing 88 kilowatts of photovoltaic panels, 60 kilowatts of battery backup, a redesign of the existing reverse osmosis desalinization plant and renovations to the dining hall and kitchen to increase natural ventilation and create a new, open-air dining lanai. Construction is projected to be complete by the end of FY18.

HONOKANAI'A RENEWABLE ENERGY & ENERGY CONSERVATION



OUR BASE CAMP: The Honokanai'a base camp was built in the mid-1980's by the U.S. Navy to support military live fire weapons training on Kaho'olawe. Later modified to support their unexploded ordnance (UXO) cleanup project, it sustained a workforce of 400+ and was designed to be resupplied via heavy lift helicopters and large ocean barges. When the KIRC was assigned management of Kaho'olawe, the remnant base proved to be disproportionate to its more basic needs - thus requiring continuous repurposing. Today, the 22-building camp includes facilities to house and feed our volunteer work crews; generate and distribute electrical power; repair equipment and vehicles used to actively manage and restore Kaho'olawe, (including former military trucks, all-terrain vehicles and heavy-equipment used to build and repair 20+ miles of improved roads); store fuel for on-island vehicles and a generator; and maintain a potable water system that uses a reverse osmosis plant to generate fresh water from the ocean. As a complete standalone facility, the camp must produce its own electricity and water and handle its own waste disposal.





COMMUNITY RESTORATION PARTNERSHIPS



BACKGROUND

A project initiated in 2012 through the Hawai'i Community Foundation, our team of community volunteers — representing schools, cultural centers, conservation organizations and others — have planted 17,834 drought resistant, salt tolerant natives at Honokanai'a. Landscapes have been stabilized around significant cultural sites and the Ocean team continually removes invasive roi, to au and ta ape; all fish that prey on native species.



FY17 saw the closing of our third consecutive Community Restoration Partnership project with Hawai'i Community Foundation; also our sole planting project for the year. 2,792 volunteer hours contributed to the outplanting of 7,834 native plants and removal of 213.5 lbs of non-native/invasive fish. HCF has granted us additional funds for the Malama Kaho'olawe project into FY18.

Engaging community members in our restoration efforts is both an economic necessity and a community responsibility; our limited staff are experts at training, designing and leading programs on-island geared to fulfill our mission, but an exponentially higher level of manpower is needed in order to carry out this work. By sharing this work with the people of Hawai'i, we actualize an important aspect of the vision for Kaho'olawe. The following volunteer groups participated in the FY17 Community Restoration Partnership project:

- Hawai'i Nature Center
- Hawaiian Canoe Club kane
- Hawaiian Paddle Sports (Kanu Wa'a)
- Hōkūle'a & UH Mānoa College of Engineering
- Hui Kāpehe (Honolulu Community College & University of Hawai'i Maui College)
- Ka Pā Hula O Ka Lei Lehua
- Kekaulike High School: Kula Kaiapuni 'o Kekaulike
- Lahainaluna High School
- Nā Kai 'Ewalu (Kanu Wa'a)
- Pacific Century Fellows









OTHER FY17 NEWS

"Thank you all so much again for allowing us and Moʻokiha to touch the sands and our voyaging kupuna of Kahoʻolawe. This experience was so fulfilling to our na'au and to honor and to be in the presence of the places and kupuna used heavily in our voyaging history is beyond words, and I am so deeply filled with gratitude towards the KIRC 'ohana. I hope that we can continue this experience in the future. Me ke aloha piha!!!!" — Kalā Baybayan, Voyager



HŌKŪLE'A HOMECOMING: In June 2017, Mālama Honua Worldwide Voyage sailing canoes Hōkūle'a (Hawai'i), Hikianalia (Aotearoa) and Fa'afaite (Tahiti) arrived on Kaho'olawe as part of the final leg of a three-year voyage around Island Earth. The return to Kaho'olawe marked the intersection of three distinct lines of the Hawaiian Cultural Renaissance: mind (traditional knowledge of our technical capabilities; voyaging), body (protection and preservation of the land) and spirt (hula). This bond was strengthened with the recognition of the next level of revival: the restoration of Kaho'olawe.



OCEAN PROJECTS: Important FY17 Ocean Program collaborations included the distribution of water temperature monitoring stations with the State Division of Aquatic Resources in order to draw correlations between coral reef health and water temperature and NOAA Pacific Islands Fisheries Science Center's Coral Reef Ecosystem Program to conduct benthic surveys at Kaho'olawe's northeast reef area. Coral Ecologist & Benthic Team Lead Bernardo Vargas-Ángel, PhD noted the Reserve's "vibrant and prolific coral development really overshadows other well developed reefs state-wide. In contrast, only coral carpets and smaller build-ups associated with rocky boulders and in protected covers were observed along the southern habitats of the island. These are the preliminary observations of our benthic surveys today; certainly there is still extensive exploration and reconnaissance to be conducted."

KANU WA'A

The KIRC launched a new canoe club partnership program this fiscal year in response to the logistically and financially unreachable demand for Kaho'olawe Island Reserve access represented by our volunteer waitlist. Kanu Wa'a (kanu: to plant; wa'a: canoe) offers an access guide to provide supervision, safety and guidance in undertaking work projects within the Reserve for one day and one night while canoe clubs provide one canoe and one escort boat to support the canoe, (which must be able

to absorb all six paddlers along with extra crew members and be able to tow the canoe in the event of an emergency); a detailed float and safety plan; all required Reserve access forms; a \$25 access fee per person; and a minimum of 500 beach plants to plant at Honokanai'a. Three canoe clubs participated in the program in FY17. Visit https://hawaiianpaddlesports.com/ malama-maui/kahoolawe/ for a brief documentary of Hawaiian Paddle Sports' Kanu Wa'a experience, (pictured on p. 17).

2017 LEGISLATIVE SESSION

At the start of the 2017 legislative session, the Kahoʻolawe Island Reserve Commission submitted its *KIRC Financial Self-Sufficiency and Sustainability Plan* as a guideline to help us gain long-term financial security. After meeting with many of our legislative leaders this session, we were successful in convincing them of the need to make an investment to Kahoʻolawe's future as an investment for all of Hawaiʻi.

In the Plan, we sought an initial investment by the State to establish a baseline requirement for KIRC staffing and a commitment to build our future KIRC Operations and Education Center at Kīhei. With this investment, we are able to secure a permanent workforce to restore and actively manage the Kahoʻolawe Island Reserve, as well as build the key infrastructure that will generate sustainable funding for the Island's long-term restoration— thereby establishing the permanent, public gateway to Kahoʻolawe.

We are grateful for the constant support and efforts made by Representative Ryan Yamane, Chairperson of the House Committee on Water and Land, for introducing and supporting numerous bills and legislation that sought to fund the KIRC's future restoration of Kaho'olawe. We send our most heartfelt appreciation to Representative Sylvia Luke and Senator Jill Tokuda for believing in the restoration of Kaho'olawe by securing funds for the KIRC in the Hawai'i State budget. Lastly, we want to acknowledge the continuing support of our district representatives, Senator J. Kalani English (Kaho'olawe), Representatives Lynn DeCoite (Kaho'olawe) and Representative Kaniela Ing (Kīhei).







Rep. Ryan Yamane



Sen. Jill Tokuda



KAHO'OLAWE BILLS







<u>HB620</u>: Introduced by Representative Yamane, Direct appropriation General Fund request for FY2018 to support operations and personnel.

RESULT: Heard by the House Committee on Ocean, Marine and Hawaiian Affairs, Committee on Water and Land and the Committee on Finance > passed with amendments > forwarded to the Senate > heard by the Committee on Hawaiian Affairs and the Committee on Ways and Means > passed with amendments. During the conference committee hearings, House Bill 100 (State Budget) passed including general funds for the KIRC, therefore HB620 did not move out of the conference committee.


HB621: Introduced by Representative Yamane, Establish a pilot photovoltaic desalinization project to demonstrate the feasibility of using solar power to convert seawater into fresh drinking water for staff and volunteers as well as for sustainable food crop and coastal restoration irrigation.

RESULT: Was not heard; pending next session.

<u>HB100</u>: State Budget bill, which, for the first time in history, included funding for KIRC personnel to continue their restoration work on Kaho'olawe.

RESULT: The House heard this measure and added funds to the State Budget Capital Improvement Project (CIP) for a **Kahoʻolawe** Native Dryland Forest Project and design funds for the Kaho'olawe Operations and **Education Center at Kīhei**. During the Senate hearing, the Committee on Ways and Means added 15 permanent positions for KIRC staff and supported the CIP funds for Kahoʻolawe. When the measure finally passed out of the conference committee, voted on by the House and Senate and signed into law by the Governor, the bill included general operating funds, 15 permanent KIRC positions and CIP funding for a Kahoʻolawe Native Dryland Forest Project.

NEXT STEPS









With the passage of Act 49 in 2017, for the first time the State Administration's Budget included permanent staff funding for the KIRC. The 15 authorized positions represented currently filled positions, but left out funding for a vacant Culture Project Coordinator (CPC) position. With both a mandate that sets the Reserve aside for traditional Native Hawaiian cultural practices and placement of the entire island on the National Register of Historic Places, this position is critical to review and coordinate public use of the Reserve and to oversee the protection of its rich, cultural and historic resources. In the next legislative session we will be seeking the addition of this previously filled position to help support this function.



Staff from left: Kaʻōnohi Lee (Administrative Officer), Grant Thompson (Logistics Specialist), Lyman Abbott (NRS III), Carmela Noneza (GIS/LAN Specialist), Cassie Smith (Volunteer Coordinator), Paul Higashino (NRS V), Dean Tokishi (ORS III), Lopaka White (Maintenance & Vessel Operator), Jennifer Vander Veur (ORS II), Terri Gavagan (Commission Coordinator), James Bruch (NRS III), Kelly McHugh (Public Information Specialist), Michael Nāhoʻopiʻi (Executive Director).

FREQUENTLY ASKED QUESTIONS

"What happened to the money?"

Until Fiscal Year 2016, KIRC funding came largely from a limited trust fund established in 1994 during the federal unexploded ordnance cleanup of Kahoʻolawe. This federal appropriation totaling \$44 million, (AVG: \$2M per year), though considerable, was not substantial enough to establish an endowment for the long-term restoration of Kaho'olawe. Today, the KIRC appeals to grant makers for specific project support; to the State of Hawai'i for support through legislative bills; and to individuals through donations, memberships and permit fees. (See page 24 to help)

"Did you clean up all of the bombs?"

The United States Navy is forever responsible for removing all unexploded ordnance (bombs) from the land and waters of Kaho'olawe — and the liability associated with its presence. The KIRC remains committed to that position and relies on the Federal Government to fulfil their obligation. Upon the 2004 completion of the Navy's cleanup, approximately 75% of the surface of the island was swept of ordnance with only 10% cleared down to the depth of four feet (see page 3). Areas that have not been cleared remain "DANGEROUS TO THE PUBLIC AND ARE NOT SAFE." As formally agreed by the Navy and State, the Navy will return to dispose of any new unexploded ordnance (UXO) found in cleared areas. The KIRC has made regular requests to our congressional delegation for federal funds for the Navy to complete their obligation.

"What do you do out there?"

In addition to a variety of projects to restore Kaho'olawe's devastated landscape; protect its critical natural and cultural resources; and make vital improvements to the island's infrastructure, we are developing an integrated mauka to makai resource management system that balances the technical aspects of modern conservation principles with a traditional cultural perspective.

"Can I fish over there?"

Trolling is permitted on two scheduled weekends each month in waters deeper than 30 fathoms (180 feet). No other fishing, ocean recreation or activities are allowed within the Reserve. (Visit kahoolawe.hawaii.gov/announce to download a Trolling Right of Entry Registration Packet). The rules governing Reserve waters are enforced by the State of Hawai'i, Department of Land and Natural Resources, Division of Conservation and Resources Enforcement (DOCARE), the KIRC and the U.S. Coast Guard. Any person violating these rules is guilty of a petty misdemeanor and shall be fined up to \$1,000 or imprisoned for up to 30 days. The KIRC may also assess administrative fines of up to \$10,000 per offense.

"Why don't you take more people?"

The KIRC's work on Kaho'olawe is critically dependent upon its volunteers. We strive to make the most of our limited volunteer opportunities, but we are primarily restricted by available funding, safety and weather conditions. The number of requests we receive to go to Kaho'olawe far exceeds our ability to take everyone, therefore we ask for your patience and understanding.

"How can I help?"

Pick your favorite way/s to connect with us (social media, newsletter, email list) to learn about work days and community events at our Kīhei Boat House site; join the Kaho'olawe volunteer waitlist; invite the KIRC to your space as a (free) speaker; read/ learn about/ share our online library and learning materials; testify at one or more legislative hearings; create a Kaho'olawe-inspired work of art to be shared; become a member; enroll as an intern; or let us know your own idea. (Links on back cover)



MAHALO: FY17 COMMISSIONERS



KAHO'OLAWE TIMELINE



'Ulu maika









ORIGINS & EARLY CONTACT

1027: Earliest existing radiocarbon date for Hawaiians on Kahoʻolawe (from petroglyph sites)

1150-1400: Chants tell of Kahoʻolawe serving as a place for voyaging canoes traveling between Hawaiʻi and the islands of southern Polynesia

1600: A thriving Hawaiian community exists on Kahoʻolawe, fishing the island's waters and farming its upland slopes.

1778: British ships under the command of Captain Cook arrive in Hawaiian waters. After raiding Kaupō, Maui, a war party under Hawaiian Chief Kalani'ōpu'u lands on Kaho'olawe, but finding little to plunder they move on to Lāna'i.

1793: Goats are introduced to Kahoʻolawe, a gift from Captain Vancouver to Chief Kahekili of Maui.

MISSIONARY PERIOD

1824: Ka'ahumanu proclaims a new code of laws including the threat of "banishment to the island of Tahoorawe [Kaho'olawe]" for lawbreakers.

1826: First criminals – a woman charged with adultery and a man convicted of theft – are exiled to Kaho'olawe.

1828: Lahaina mission station reports Kahoʻolawe possesses one school with 28 pupils (adults as well as children).

1848: Kamehameha III institutes the Great Mahele, replacing traditional land stewardship with the western concept of land ownership; Kahoʻolawe is among former "crown lands" transferred to the Hawaiian government.

1850: Adventurer Edward Perkins visits island; notes large herds of goats damaging native vegetation.

1852: Last prisoner on island removed due to illness.

RANCHING PERIOD

1857: Government inspectors report "some fishermen living on Kaho'olawe, maybe not over fifteen, if the men, women and children are combined."

1858: Government leases Kahoʻolawe to R.C. Wyllie, Chancellor of the Kingdom, and Elisha H. Allen, Minister of the Interior, for 20 years at \$505 per year; survey finds 50 Hawaiians in part-time residence.

1859: Approximately 2,000 sheep are released on island.

1866: Government census records 11 males and 7 females living on island; all appear to be employed by sheep ranch.

1875: King Kalakaua and his entourage visit the island, noting presence of "20,000 sheep, 10 horses, 6 native men, 2 white men, 2 full-Hawaiian women, 2 small children, 4 houses, 2 dogs and a few hundred goats."

1879: Reports of severe overgrazing, with "the upper plains entirely denuded of top soil...the whole interior plain has been so swept by wind and floods, that nothing but a very hard red grit is left."

1893: With support of U.S. Marines, a Committee of Safety consisting of white businessmen overthrows the government of Queen Lili'uokulani.

1898: Smugglers found stashing opium on Kahoʻolawe.

1898: Hawaii becomes a territory of the United States.

1910: To prevent further environmental degradation, Gov. Walter Frear makes island a forest reserve under the control of the Board of Agriculture and Forestry.

1913: Bishop Museum sends scientific expedition to island to collect biological specimens and locate archaeological sites.

1918: Kaho'olawe withdrawn from forest reserve and leased to rancher Angus MacPhee for 21 years at \$600 per year. **1920**: H.A. Baldwin joins MacPhee to form Kaho'olawe Ranch Company.

1931: Bishop Museum sends scientific expedition to island, leading to publication of Archaeology of Kahoʻolawe, describing 50 early Hawaiian sites.

1933: Baldwin and MacAfee obtain second 21-year lease at a rent of \$100 per year.

1941: Honolulu Advertiser reports that due to efforts of Kahoʻolawe Ranch Company, the number of goats on the island has been reduced to 25.

MILITARY, PROTEST AND JOINT-USE PERIOD

1941: U.S. Army signs \$1/ year sublease with Kahoʻolawe Ranch Co. for bombing rights; upon Pearl Harbor attack (December), martial law is declared in HI and Kahoʻolawe is seized by military for training and use as bombing target.

1942-45: During World War II, Kaho'olawe serves as target for testing torpedo bombs, beaches used as staging grounds to prepare for landings at Tarawa, Okinawa and Iwo Lima.

1953: President Eisenhower signs executive order reserving Kaho'olawe for use by Navy, with stipulation that when no longer needed it will be returned in a condition "reasonably safe for human habitation."

1959: HI obtains U.S. Statehood.

1965: Navy detonates 500 tons of TNT near Honokanai'a to simulate an atomic explosion ("Sailor's Hat").

1969: Discovery of an unexploded 500-lb. bomb on Maui prompts U.S. Rep. Patsy Mink to call for Navy to halt bombing on Kahoʻolawe.

1976: Protestors make first, unauthorized landing on island; PKO files lawsuit against Navy to stop bombing.

1977: Kimo Mitchell and George Helm lost at sea off Kaho'olawe during protest effort.

1980: Navy and PKO sign Consent Decree allowing them regular access to island for religious, cultural, educational and restoration activities.

1981: Kahoʻolawe placed on National Register of Historic Places.

1990: President Bush halts bombing; U.S. Congress establishes a commission (KICC) to study and recommend terms for returning Kahoʻolawe to the State of Hawai'i.

1993: Congress votes to end military use of Kaho'olawe; State creates Kahoʻolawe Island Reserve Commission (KIRC) to plan the island's future. Navy removes the last goat.

I OLA KANALOA!

1995: Palapala Hoʻonohonoho Moku'āina O Kaho'olawe (Kahoʻolawe Use Plan) completed.

1996: Kahoʻolawe: Rebirth of a Sacred Hawaiian Island exhibit at Bishop Museum.

1997: The first of three rain ko'a are built on island to honor Kane and to call for rain. Also, Navv awards contracts for the removal of UXO and commences the Kahoʻolawe UXO Clearance Project. 10% of the \$400M budget becomes the Kaho'olawe Rehabilitation Trust Fund to launch restoration projects.

2001: First gathering of traditional sailing canoes at Honokanai'a.

2002: 500,000 gallon rain catchment system and Lehua rain koʻa built. An executive order designates eight acres of Kīhei property for the KIRC's future use as an operations, education and cultural center. "Ke Aloha Kupa'a I Ka 'Aina" - Steadfast Love for the Land exhibit at the Smithsonian Institution in Washington, D.C.

2003: Transfer of access control is returned from the U.S. Navy

to the State of Hawai'i in a ceremony at 'Iolani Palace on Nov. 13. Access Guide Training Pgm. is developed with Access and Risk Management Plan.

2004: U.S. Navy ends UXO Clearance Project. Gathering of canoes to honor participants of the early protest movements. Large-scale planting projects begin, initiated by Clean Water Act funding. The KIRC's Kīhei Boat House is built and used as the Maui operations center.

2005: KIRC starts large-scale marine debris removal, initiated by NOAA funding.

2006: First stewardship agreement (Palapala 'Aelike Kahu'aina) created to cooperate on island projects. Kahoʻolawe exhibit at Ritz Carlton-Kapalua's annual Celebration of the Arts. Malama Kahoʻolawe curriculum is completed.

2008: Boat operations replace helicopter use. Conversion of ex-Navy facility to on-island culture/ education center.

2009: Kūkulu Ke Ea a Kanaloa. the Culture Plan for Kahoʻolawe is completed. The first solar panels are installed on island.

2011: First food crops are harvested on-island ('uala).

2013: KIRC builds structure in the remote valley of Hakioawa to house and support stewardship volunteers. Legislature-mandated audit concludes Trust Fund will be depleted by 2016. Aloha Kahoʻolawe campaign raises \$40K in donations in 30-days.

2014: He Moku Poina 'Ole (The Island Does Not Forget /An Island Not Forgotten), exhibit at Maui Historical Society. I Ola Kanaloa plan completed by the KIRC, PKO and OHA. Kīhei Boat House property begins community-use programming.

2015: The KIRC is appropriated \$1M in General Funds; its first State funding since 1994.

2017: Mālama Honua Worldwide Voyage comes to Kaho'olawe; the return of the canoes.











MAHALO: FY17 DONOR LIST

PATRONS

Margaret Enomoto Pamela Omidyar Joan Pedro, in memory of David Pedro Ellen Pelissero Servco Foundation Ranian Sharma Norma Wong Rebecca Zalke

BENEFACTORS Milton Arakawa Bryan Berkowitz Anita & Vince Bradley Jon Brito James Case Robert Cole Shawna Cooper James & Karen Dewinter Jim Grey & Marie Felde Tracy Flanagan Terry & Libby Fulton Allison Gaughan Jeff Gaughan Mary Anna Grimes Stephen Hack Bill & Elaine Hartleb Hawaiian Paddle Sports LLC Li Hay Chatten Hayes

Charles Ice

Jay Jensen

Calvin Ichinose

Patricia Justice Kim Kalama Howard J. Kantner Sabra Kauka Pauline Kawamata Jaime Kinoshita Oliveira **Bob Law**

Carol Marie Lee Herb Lee Jr. Richard Levy Will Lichty Nikola Livic

Michele Loudermilk Christopher Lovvorn Jesse Markham **Marty Martins** Cindy McCaffrey Kimberly Mills Napili Shores Hawaii

Frances O'Reilly Gary Passon Mitchell Pratte Timothy Reilly Michael J. Rineer Winona Rubin Mary Santa Maria Leona Seto-Mook Vincent Shigekuni

Martin Stepanek Laurence Stevens Wren Wescoatt Rachel Whalen-Holderbaum

Eva Wisemark Vernon Wong

SUSTAINERS

Bob Ativeh Ann Cabot Megan Dalton Susan Forsyth Joseph Foster Robert Fox Chris & Barb Harmer Lea Hong Mark Hyde Charles ice Anna Kaohelaulii Richard Kawatani Rob & Sally Kaye Virginia Pedro Jaime Pfeffer

DONORS

Rob Weltman

Chauncey Asing James Bailey Linda Copman Maxine Kuoha Melanie Rico Madori Rumpungworn Jonathan Tichy Pamela 7irker

FY17 PARTNERS

808 Cleanups Alu Like, Inc.

Cynnamon & the Cho Family Harmer Communications Hawai'i Community Foundation Hawai'i Invasive Species Council Hawai'i Tourism Authority

Kapalupalu o Kanaloa management team: National Tropical Botanical Garden, Maui Nui Botanical Gardens, Plant Extinction Prevention Program, Ho'olawa Farms, Harold L. Lyon Arboretum

KOAIT

Maui Ocean Center

National Fish and Wildlife Foundation

Native Hawaiian Museum Services, Institute of Museum and Library Services

NOAA Marine Debris Program & Humpback Whale Sanctuary

Office of Economic Development, County of

Seven Isles Charters Ulupalakua Ranch

Zapata

"This kuleana belongs to all who live and care about Hawai'i and all that it means to malama e aloha 'aina."

— Kam Louanne, Kamehameha Schools

GET INVOLVED!

All clickable from www.kahoolawe.hawaii.gov or from contact info on back cover.



Access our FREE online Malama Kahoʻolawe curricula (grades 7-12) and teaching materials, chants, historic documents, Living Library and Kahoʻolawe *Island Guide* mobile app.



Schedule an appointment in our office library or visit our e-news, blog, Facebook, Twitter or Instagram outlets.



Make a taxdeductible donation to the Kahoʻolawe Rehabilitation Trust Fund or make a contribution of new or used equipment to support the KIRC mission.




Apply for a Hui Kāpehe paid internship or schedule a group work day at our Kīhei site, where Kahoʻolawe experts are developing a community learning space.



Request a guest speaker for your office. classroom or other gathering, (all islands), then testify! The Legislative Session lasts from Jan - May; register at capitol.hawaii.gov for hearing notices.

ALOHA KAHO'OLAWE



Individual donations are critical to our efforts to protect restore and preserve the ocean and land of this important cultural reserve.

If you have been impacted by Kaho'olawe — as a volunteer, friend, teacher, student, researcher or other community or family member, we invite you to renew today (or to join a friend!) in order to help make a difference for this special place.

GIVING LEVELS & BENEFITS:

Benefits Include	Sustainer	Benefactor	Patron
Newsletter Advertising			✓
KIRC Logo Gift		✓	✓
Seabird Restoration Sticker	✓	✓	✓
Subscription to Ko Hema Lamalama	✓	✓	✓
e-News Enrollment	✓	✓	√
Mahalo!	✓	✓	√







DONOR FORM

Send this completed form with your donation to: 811 Kolu Street, Suite 201 | Wailuku, HI 96793.

Checks may be made payable to Kahoʻolawe Rehabilitation Trust Fund. You can also give online at kahoolawe.hawaii.gov/donations.shtml.

CONTACT INFORMATION:

Addr	 PSS
E-ma	il
Phon	e
GIFT	TYPE:
○ SI	JSTAINER (\$50-\$99 \$25 with student ID)
ОВ	ENEFACTOR <i>(\$100-\$499)</i>
O P/	ATRON <i>(\$500 & up)</i>
	Benefactor and above, please mark preferred shirt size (1 ST come, 1 ST served): 2XL XL YOUTH
th	am not interested in becoming a Member at is time and have included a donation the amount of \$

Comments

The KIRC is a 170(c)(1) government nonprofit, authorized per IRS Publication 557, to receive taxdeductible contributions to programs that serve a public purpose. Donors should always consult with their tax advisors before claiming any tax-deductible charitable contributions.



Kūkulu ke ea a kanaloa - The life and spirit of Kanaloa

Logo and motto of the KIRC, symbolizing the he'e, or octopus form of the god Kanaloa and the kupu o ka 'aina, or re-greening of the island.

facebook.com/KircMaui

twitter.com/KIRCMAUI

instagram.com/kahoolaweislandreserve

kircblog.blogspot.com

Download our free mobile app: Kahoolawe Island Guide

811 Kolu Street Suite 201 | Wailuku, HI 96793 Tel: (808) 243-5020 | Fax: (808) 243-5885 Email: administrator@kirc.hawaii.gov Web: kahoolawe.hawaii.gov

Copyright ©2017 Kaho'olawe Island Reserve Commission. All rights reserved. No part of this report may be reproduced or transmitted in whole or in part in any form without the express written permission of the Kaho'olawe Island Reserve Commission.